

Myanmar World Water Day 2017











Pilot Testing the River Basin Management Approach in Bago Sub-basin

Nay Pyi Taw March 13, 2017

Toe Aung, Forest Department and Ingrid Nesheim, Norwegian Institute for Water Research, NIVA,



Cooperation between Forest Department and NIVA – 2015-2018

Initiated with a visit by the Myanmar Minister, U Win Tun (MOECAF) in Oslo 2012.

The IWRM project was developed as a collaborative effort during the project pre-phase – where a project steering group came to consist of representatives from FD / MONREC, IWUMD/MOALI, DWIR / MOTC and NIVA.

Project Facebook a platform for two-ways communication

Overall objectives of the project:

- Well-functioning IWRM system implemented for inland waters at the national level
- Management of water resources in line with National Water Framework Directive (NWFD)

Log in to AquaMonitor SI



http://www.niva.no/myanmar







Two policy frameworks in Myanmar

- National Water Framework Directive (NWFD)
- National Water Policy (NWP)

have been published promoting Integrated Water Resources Management (IWRM); these are important reference documents in the project.

It has been decided to use the **EU Water Framework Directive (EU WFD)** as an important *international* reference framework for IWRM in the project.

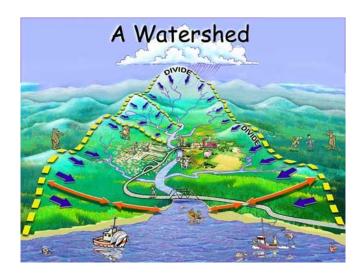
The EU WFD focuses on:

- River Basin Management
- Coordination of sector and environmental authorities
- Stakeholder involvement



Pilot testing the river basin management approach in the Bago Sub-basin, a project component of the IWRM project

- Coordinated water management for surface waters, the marine influence area and ground waters within a river basin;
- Across administrative borders like states, regions, towns, and municipalities



 Integration of sector authorities, experts and disciplines, involvement of stakeholders - and the of use common thresholds and environmental standards

For the preparation of cyclic River Basin Management Plans



The River Basin Management Plan (RBMP)

- 1. Characterization of water bodies including; environmental status, water use and pressure impact analysis
- 2. Status classification, problem identification, and environmental goals

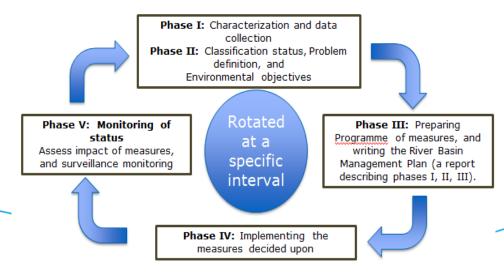
3. Programme of Measures

The plan sets the summary of actions to reach environmental goals:

Systematic water management

The above is followed by steps:

- 4. Implementation of Measures;
- 5. Monitoring and assessment





Delineation of Sittaung River Basin

Two workshops in Bago with 50 -60 attendants from different ministries were organized to discuss delineation of Sittaung River Basin Area, and Subbasin Areas.

Four alternatives were suggested, the figure shows the favored alternative.

This alternative considers the Bago-Sittaung canal combining the Sittaung River with the Bago River, an alternative also considering the political unity within the Bago District

A Bago Sub-basin management plan will be produced.



Bago Sub-basin Area Committee

embraces all relevant sector and environmental authorities within the administrative units of the Bago Sub-basin Area.

Non- Governmental Stakeholder Group

Embraces people from NGOs, CBOs, private actors, and civil society members.

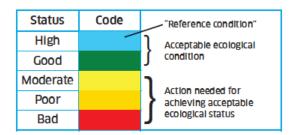
The two groups meet regularly to discuss prioritized management issues, environmental objectives, the program of measures for the development of the Bago Sub-basin Management Plan.





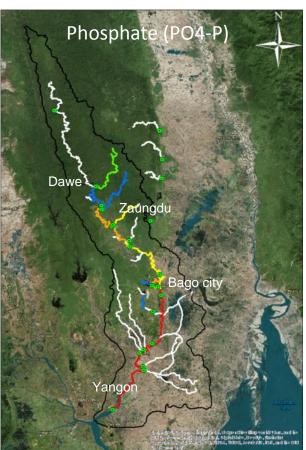


Characterization in Bago Sub-basin





Ammonia (NH₄⁺) is a gas that is produced by bacteria and animals when they decompose organic matter. High levels are harmful to biology



Phosphate (PO4-P) may enter the river from sewage (toilets), agricultural fields (fertiliser) and animals.



Macroinvertebrates show responses to organic pollution in Bago River

Prioritized management issues discussed in Bago Sub-basin area Committee, and Bago Non-governmental Stakeholder Group

Bago township	Thanatpin ts	Kawa ts	Waw ts
Sewage	Salt water intrusion	Salt water intrusion	Salt water intrusion
Garbage	Invasive shell	Invasive shell	Invasive shell
Sand mining	species destroying	species destroying	species destroying
Industrial waste	the paddy fields	the paddy fields	the paddy fields
River Bank Erosion	High concentration	High concentration	High concentration
and Sedimentation	of phosphorus and	of phosphorus and	of phosphorus and
	nitrogen	nitrogen	nitrogen
	Ground water	River bank erosion	River bank erosion
	pollution	and sedimentation	and sedimentation
	River Bank Erosion		
	and Sedimentation		

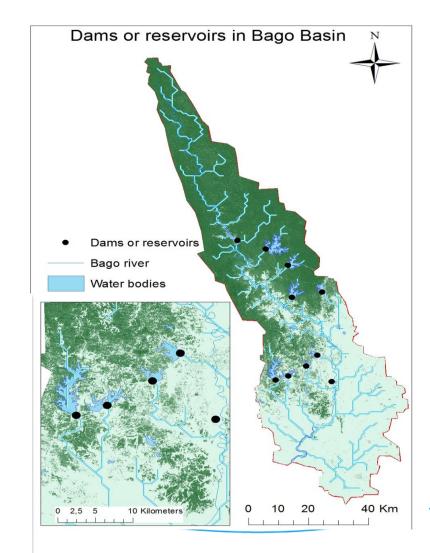


Environmental objectives and Water body types (discussed in meetings Nov 2016 and 2017)

A water body is exposed to similar pressure types (factories, agriculture, towns, dams), and it is linked to the same environmental objectives

Five suggested water body types:

- Protected areas (wetlands and biodiversity)
- Dams for irrigation and drinking water
- Upstream Bago (deforestation)
- Bago city (sand mining, sewage, waste)
- Downstream Bago (sand mining, main pressure agricultural area)



Abatement measures and water body types

A water body is exposed to similar pressure types (factories, agriculture, towns, dams), and it is linked to the same environmental objectives. Monitoring is ongoing in 35 samples sights in Bago.

Five suggested water body types:

- Protected areas (drinking water ...)
- Dams for irrigation
- Land-use up-stream Bago (deforestation)
- Bago city (sand mining, sewage, waste)
- Down-stream Bago (sand mining, main pressure agricultural area)

ABATEMENT MEASURES

ABATEMENT MEASURES

ABATEMENT MEASURES

ABATEMENT MEASURES

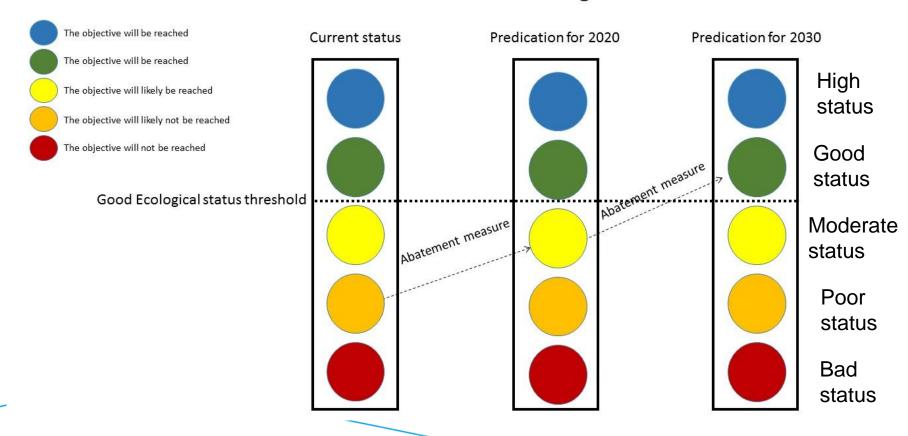
ABATEMENT MEASURES



Aims

Environmental Goals and Abatement Measures

Environmental goals





Up-stream water bodies and abatement measures

Up-stream Bago City

Deforestation **Pressures** Slash and burn

Overfishing

Aims NWFD + **Forest** Policy + **Fishery** Policy +

etc





Examples of possible abatement measures:

Reforest along river banks/ Vegetated Buffer Strip along the river bank

Reduce conventional plantations

Resettlement of illegal setteement in critical watershed area

Give no permit to the rubber plantations in the critical watershed area



Upstream Bago City, some first suggestions of abatement measures

Abatement Measures	Responsible Institutions	Regional/ District or Township Level
Reforestation and Rehabilitation (e.g. Kan Daw Gyi watershed area)	FD, GAD	Regional
Capacity Building and Training to local people how to use the pesticides and chemical fertilizers	Agriculture, GAD	Regional, District, Township
Establish watershed plantation, Community Forestry and River Bank wall construction to protect soil erosion	DWIR, FD, GAD	District, Township
Enforce rules and regulations, and public awareness to local people, not to dump near the river and in the river	GAD, ECD, Education Department, Health Department	Regional, District, Township
Sand mining (EIA/SIA, should permit and lincense rules and policy of current)	GAD, DWIR, ECD	Regional, District, Township

Major achievements

- Pilot establishment of Bago Sub-basin Area Committee and Non-governmental Stakeholder Group – with secretary and chair person.
- Monthly water sampling and analysis for water quality data in the Bago River.
- There is an ongoing process for the development of Bago Sub-basin management plan established which follows a systematic water management cycle reflecting the EU Water Framework Directive.

The plan is intended to deploy as a basic for RBMP of the whole country!



Thank you for your time and your attention!

Norwegian assistance to

Myanmar in the field of

REPORT SNO 7013-

Myanmar: Pilot introducing the National Water Framework Directive

Ingrid Nesheim, Bente M. Wathne, Bo Ni, Zaw Lwin Tun

minorals and timb to damage related ment of national w work entitled, the N covers principles su ples in the Sittaung sunnort the nilot in




Framework notes a

for Integ



RAPPORT L.NR. 7027-2016





Integrated Water Resources Management -

ကျေးဇူးတင်ရှိပါသည်။







